#### Michelle Stuart: Drawn from Nature

### **Exhibition Checklist (Chronological List)**









#### Specimens, 1968-ongoing

Wooden boxes, glass bottles with earth specimens, bone and stick specimens
Dimensions variable, c. 12 x 18 x 3" / 30 x 45 x 8 cm

### Pedestal Required


Earth Diptych: Self Imprint/No Imprint, 1969
Earth, structolite, wood
8 3/8 x 9 ½ x 3" / 22 x 25 x 8 cm

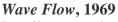
#### Pedestal Required

Earth Box, 1969
Earth, wax, paper, cloth, metal, wood 6 1/4 x 5 1/4 x 1 3/4" / 16 x 14 x 5 cm


### Pedestal Required

*Moon*, 1969 Pencil on paper 29 ½ x 29 ½" / 74.3 x 74.9 cm





Pencil, watercolor, with photographs of moon on paper  $24 \frac{3}{4} \times 32 \frac{3}{4}$ " /  $63 \times 83$  cm



Fault Line, 1969-70

Pencil and watercolor on paper 25 x 32 3/4" / 63.5 x 83 cm



## Sequence Development: Fault Line, 1969-70

Earth and graphite rubbed on paper, black pine support 3 units at 24 x 24 x 3" / 61 x 61 x 8 cm each



### Seeded Site, 1969-70

Graphite, pencil on paper with seeds on grey pine support 24 x 24 x 3" / 61 x 61 x 8 cm







**Sand, 1969-70** Pencil on paper 32 3/4 x 25 1/8" / 83 x 64 cm

*Stone*, **1969-70** Pencil on paper 33 3/4 x 25 7/8" / 86 x 65.5 cm

Changes in the Earth That Make an Imaginary Land, 1972
Graphite and ink on paper 32 3/4 x 24 3/4" / 83 x 63 cm


*Katsbaan*, *NY* **1973**Graphite frottage on muslin backed paper
45 x 31 x 2.5" / 115 x 79 x 7 cm



#1 Woodstock, NY 1973, Graphite pencil on muslin-backed paper 144 x 62" / 366 x 158 cm



#5 Moray Hill, NY, 1973, Graphite stick on muslin-backed paper 144 x 62" / 366 x 158 cm



Rock Layer Strata Continuum: Project Drawing, 1974 Liquid graphite and earth, Moray Hill, NY 27 x 37" / 68.5 x 94 cm



*Project Tunyo*, 1974 Graphite and earth, New Mexico, on paper approx. 11 ½ x 8 ¾" / 29 x 22 cm



*Niagara Gorge Path Relocated*, **1975** NTSC looping DVD black and white, silent, 36min

Photograph - 14  $\frac{1}{4}$  x 16  $\frac{3}{4}$ " / 36 x 42.5 cm



Water Path/Flower Mountain: Garden for the Re-birth of a Military Bunker at Fort Tilden, Breezy Point, NY, 1975-1976

Graphite and watercolour on rag paper 24 x 36" / 61 x 91 cm



## East/West Wall Memory Relocated, 1976


Photograph shows parallel wall displacement 14 x 30 3/4" / 35.5 x 78 cm



Color/Time/Landform
Transformations (Tomkins Cove
Quarry, NY), 1977
Photograph - 14 1/4 x 16 3/4" / 36 x 42.5
cm









## Color/Time/Landform Transformations, project drawing and maps, 1976-77

Map, black and white photograph and graphite overlaid with vellum and pen and coloured pencil, on a paper support

26 <sup>3</sup>/<sub>4</sub> x 32 <sup>3</sup>/<sub>4</sub>" / 68 x 83 cm

Color/Time/Landform Transformations III, Tomkins Cove Quarry, NY, 1977

Colour Coupler photo prints, pencil 26-5/8 x 32-3/4" / 67.6 x 83.2 cm

Color/Time/Landform Transformations, Tomkins Cove, NY video site, 1977

Rock marks from site, graphite, photocopy of map, pencil, muslin-mounted paper 26 7/8 x 32 3/4" / 68.25 x 83 cm

*Time/Memory/Relocated*, 1977-2011 Analog photographs taken in 1977 and digitized in 2011 approx. 25 x 42" / 63.5 x 107 cm




## Petroglyph, New Mexico, 1978 Earth, muslin-mounted paper, analog/digital photographs, reassembled in 2010 32-3/4 x 38-3/4" / 84 x 99 cm



San Juan Ermita, Chiquimula, 1978
Earth and rocks from Guatemalan site, cloth, string, muslin-mounted rag paper
9" x 7" x 3" / 23 x 18 x 8 cm
15 pages

**Pedestal Required** 




# Stone Alignments/Solstice Cairns, 1978-79

Graphite and photographs (digital prints replacing the analog photographs) on paper 25 1/8 x 32 3/4" / 64 x 83 cm



## Stone Alignments/Solstice Cairns, 1979

Permanent land work Rowena Plateau, Oregon, 3200 boulders, varying sizes, overall 1000' x 800' approx, 5' high Colour photograph 15 3/4 x 20 3/8" / 40 x 51.75 cm



## Diffusion Center: Fort Ancient Site, OH, Location Chart, part of a larger installation, 1979-80 Colour Coupler photo prints,

Colour Coupler photo prints, imaginary site map, pencil, gouache 34-1/2 x 45" / 88 x 115 cm



Avebury, Wiltshire Love Letters, 1979
Earth and bird feather from Avebury,
England hand made paper
11 ½ x 8 ½ x 4" / 29 x 21 x 11 cm

**Pedestal Required** 



Chalk and Landforms. The White Horse at Uffington, Berkshire Downs, 1980

Earth from site, black and white photographs, rag paper, mounted

10 7/8 x 15 1/4" / 27.5 x 38.75 cm



Cultivated Marks & Earth Draws
Near Stonehenge, 1980

Earth from site, black and white photographs, rag paper, mounted

11 3/8 x 11 3/4 " / 29 x 30 cm









# Earth and Landform Study, Overton, Dragon Hill, 1980

Earth from site, black and white photographs, rag paper, mounted 11 3/8 x 15 1/4" / 29 x 38.75 cm

Ridgeway Near Overton Hill, Avebury, England, 1980

Earth from site, black and white photographs, rag paper, mounted 11 3/8 x 11 3/4 " / 29 x 30 cm

From the Site of the Sanctuary, Overton Hill, Avebury, 1981
Earth from site, black and white photographs, rag paper, mounted 11 3/8 x 11 3/4" / 29 x 30 cm

The Ridgeway Down at Avebury, 1981,

Earth from site, black and white photographs, rag paper, mounted 11 3/8 x 11 3/4" / 29 x 30 cm




Stone Tools, 1981
Pencil, watercolor, muslin-mounted paper
24 x 36" / 61 x 92 cm

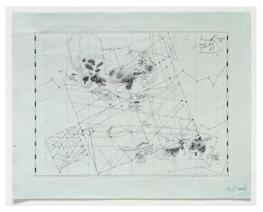


Nazca Lines Chart Book, 1981-82 Earth and graphite on handmade paper 11 ½ x 31" x 2 ¼" / 29 x 79 x 6 cm overall

Pedestal Required



Sacred Precincts from Dreamtime to the South China Sea. . . Mariners Chart, 1984
Graphite on paper 52 ½ x 83 ½" / 133 x 212 cm




Sacred Precincts Map, 1984 Ink, graph paper 20 x 24 <sup>3</sup>/<sub>4</sub>" / 51 x 63 cm



Sacred Precincts: Nantucket Excavation (Tom Nevers Head, Nantucket Island, MA) 1984, summer Photograph - 14 ½ x 16 ¾" / 36 x 42.5 cm



Night Passage Signalling Two Suns, Noto Island, Finland, 1985 Photograph - 14 ½ x 16 ¾" / 36 x 42.5 cm



Night Passage Signalling Two Suns, Noto Island, Finland, 1985 Graphite on paper 20 x 57 ½ " / 51 x 146 cm



Baltic Boat Book, 1985
Images on both sides of page, earth, hydrocal, linen, encaustic (beeswax/brown wax), pigments
8 ½ x 9 x 3 ½" / 22 x 23 x 9 cm
22 pages

**Pedestal Required** 









## Book of the Stone, 1984-1985 Earth from Machu Picchu, hydrocal cover, brown wax, linen, muslin-

mounted paper 9 x 9 x 2 ½" / 23 x 23 x 7cm 9 pages

**Pedestal Required** 

Leather Boat, 1985 Leather over wood structure 3 1/8 x 5 3/8 x 22" / 8 x 14 x 56 cm

Pedestal Required


River Queen, 1986
Wood and metal, beeswax/brown wax
4½ x 17 x 4" / 11.5 x 43 x 10cm

**Pedestal Required** 

Navigating the Sea...Reflecting the Stars (Homage to Captain James Cook), Cook Inlet, Alaska, 1986
Photograph - 14 1/4 x 16 3/4" / 36 x 42.5 cm










Starchart Constellations, ancient barn in Wanas Sculpture Park, Knislinge, Sweden, 1992
Photograph - 14 1/4 x 16 3/4" / 36 x 42.5 cm

Seed Calendar: AGH, 1992 Seeds from Amagansett, rice paper 21 <sup>3</sup>/<sub>4</sub> x 20 <sup>1</sup>/<sub>4</sub>" / 56 x 51.4 cm

Seed Calendar #38, 1993 Columbine seeds from Amagansett, rice paper 11 ½ x 12 ½" / 28.5 x 31.75 cm

Seed Calendar: Samara, 1993 Amagansett maple seeds, rice paper 18-1/4 x 17-1/2" / 47 x 45 cm











Seed Calendar: September, 1993 Boxelder seeds from Amagansett, ink, china paper 15 x 15" / 38 x 38 cm

Seed Calendar: San Cristobal (San Cristobal de las Casas, Chiapas,

Seeds, ink, wax, rice paper 23 x 22" / 59 x 56 cm

Mexico), 1993

Seed Calendar: Sunflowers, 1993 Sunflower seeds from Amagansett,

Roman Seed Calendar I, 1995 Seeds from Rome, silver, watercolor, pencil on china and rice paper 18 x 18" / 45.75 x 45.75 cm





## Roman Seed Calendar II, 1995 Seeds from Rome, ink, rice paper 18 ½ x 18 ½" / 47 x 47 cm

### Ring of Fire, 2008-09/2010,

Wall piece: inkjet-printed analog photographs, archival paper; metal table: stones, wood container, seeds, Tonga tapa cloth, cotton cloth, basket Wall piece: 58" x 119" / 148 x 303 cm; table: 28 ½" height x 40" width x 18 <sup>1</sup>/<sub>4</sub>" depth / 72 x 102 x 46 cm